

Eidgenössische Technische Hochschule Zürich Swiss Federal Institute of Technology Zurich

unforeSeeable Earthquakes in Switzerland

An Exhibition That Makes Earthquakes Visible on the Occasion of the 100th Anniversary of the Swiss Seismological Service.



Contents

Part 1: Circling the Rotunda

Part 2: Triangular Towers

Part 3: Maps (inside the rotunda)

Part 4: Animations (inside the rotunda)

Circling the Rotunda

Earthquake Country

Is There a Tradition of Earthquakes in Switzerland?

Seismic activity in Switzerland and the formation of the Alps are closely linked and can be attributed to the same underground processes. Because these movements have been happening for millions of years, there is a very long-standing tradition of earthquakes in Switzerland.

What Do We Know about Earthquakes in Switzerland Long Before Our Generation?

Thanks to historical sources, we can trace the history of earthquakes in Switzerland back to the 11th century. In late antiquity and the early Middle Ages, the written culture was not so strong as it is today, so there are only a few references and brief descriptions that refer to earthquakes. "Natural archives" provide valuable information for these periods and those even further back in history. Examples for such natural archives are lake-bed sediments that document soil slippage as a result of earthquakes, broken stalactites and stalagmites in caves, and archaeological findings. However, these paleo-seismological methods are not entirely reliable.

of smaller lithospheric plates. These plates can converge, diverge, or grind past each other.

Earthquakes are caused by a sudden release of stress along faults in the crust. Due to continuous motion of tec-

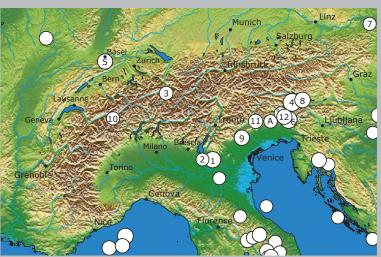
45,000 people were left homeless.

What Have Been the Biggest

Earthquakes in the Alps?

The earth's crust consists of several large and a number tonic plates, stress builds in the rock on both sides of a fault. When the stress exceeds the strength of the rock, it is released in a sudden, jerky movement. The seismic energy released propagates as waves through the earth and along its surface, and these waves cause the shak-ing that we feel.





Strong earthquakes have occurred in and around the Alps time and time again in the past.

The last major earthquake in the Alpine region happened in northern Italy in 1967. This Friuli earthquake (No. 12 on the map) claimed 989 lives and injured 2,400 people; about

Map with the largest earthquakes (magnitude \geq 6) in and around the Alps in the last millennium. The numbered circles indicate the earthquakes in the Alps and on the Swiss plateau as listed in the table. The size of the cir-

cles is proportional to the magnitude. The unnumbered circles mark earthquakes outside the Alpine region. The aftershocks of the 1976 Friuli earthquake (earthquake No. 12) are labeled "a" and "b."



to find out is and the



Background information on the biggest earthquake in Switzerland to date can be found on the panel entitled Basel

t recent earthquake in rland can be found on the





Which Were the Biggest Earthquakes in Switzerland?

The second-strongest historically confirmed earthquakes in Switzerland occurred in Graubünden and Valais in 1295 and 1855, respectively. The largest earthquake to the north of the Alps struck Basel in 1356. Instrumental earthquake measurements have only been possible since the 20th century and the invention of seismographs and seismometers. In order to understand the impact of earlier events, researchers rely on historical reports from eyewitnesses that are used to derive the intensity of the earthquakes.

Examination of lake-bed sediments proves that the high-
est known tsunami wave on Lake Lucerne reached a heightUnterwalden with a magnitude of 5.9 on September 18,
1601, that caused multiple underwater slippages at the
same time.

Date	Location	Magnitude	Intensity
10/18/1356	Basel (BS)*	6.6	IX
09/03/1295	Churwalden (GR)	6.2	VIII
07/25/1855	Stalden-Visp (VS)*	6.2	VIII
03/11/1584	Aigle (VD)*	5.9	VIII
09/18/1601	Unterwalden (NW)	5.9	VIII
04/1524	Ardon (VS)	5.8	VII
01/25/1946	Sierre (VS)*	5.8	VIII
09/10/1774	Altdorf (UR)	5.7	VII
12/09/1755	Brig-Naters (VS)	5.7	VIII
08/03/1622	Ftan (GR)	5.4	VII

* Including strong aftershocks.



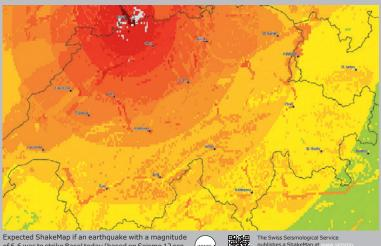


Basel

What Happened in Basel in 1356?

Following at least one foreshock on the afternoon of October 18, 1356, an earthquake with a magnitude of 6.6 shook the city of Basel at around 10.00 p.m. This is the largest documented earthquake in the history of Switzerland.

	Scarcely felt
II–III	Weak
IV	Largely observed
V	Strong
VI	Slightly damaging
VII	Damaging
VIII	Heavily damaging
IX	Destructive
X+	Destructive ++



of 6.6 was to strike Basel today (based on Seismo 12 sce-nario). A ShakeMap depicts the ground shaking triggered by an earthquake at every point in Switzerland

es a ShakeMan at uake with a



Basel, 1356, fictional depiction from the 16th century, Sebastian Münster

Further information on major earthquakes in the Alpine region can be found on the panel entitled Earthquake Country

Numerous houses collapsed, which caused several fires relatively few people were killed because most were al-that could not be put out for a long time. Considering the ready outside following the foreshock. strength of the earthquake and the destruction caused,

The geological structure of the Rhine Plain, the southern end of which is in the Basel region, is primarily respon-sible for the strong earthquakes in the area. After Valais, the area around Basel has the highest seismic hazard in Switzerland. There has been evidence of earthquakes in

the history of Basel and its immediate vicinity since the 14th century. There may have even been a major earthquake near the Roman settlement of Augusta Raurica in around 250.

What Would Happen If There Were an Earthquake in Basel Today?

In May 2012, the government and the cantons evaluated how well prepared they were for the repercussions of a strong earthquake in Switzerland. The Seismo 12 exercise was based on the scenario of an earthquake near Basel with a magnitude of 6.6.

1,000-6,000 fatalities

60,000 seriously and slightly injured people

* * * * * * ***** ***** ****

1,600,000 short-term homeless

***** <u>አሉአሉአሉአሉአሉአሉአሉአሉአሉአሉአሉአሉአሉአሉአሉአሉአ</u> ****

50% of buildings damaged

CHF 50 billion to 100 billion property damage







Institution



When Was the Swiss Seismological Service Set Up?

With the anchoring of earthquake monitoring in a federal act in 1914, the Swiss Seismological Service became the official federal agency for earthquake monitoring. The government thus transformed what had been a voluntary activity performed by the Swiss Earthquake Commission since 1878 into an institution that is attached to ETH Zurich today. Since its establishment 100 years ago, the Swiss Seismological Service has recorded around 13,100 local earthquakes.

Then

In the beginning, Alfred de Quervain (on the right in the left photo, in the building pit for the universal seismograph he developed), director of the Swiss Seismological Service, only had one assistant and temporary staff to carry out the department's work. Today, the Swiss Seismological Service employs an international, 60-strong team.

The images show, on the left, a transportable seismograph (from around 1920), in the middle, the Zurich universal seismograph that weighs 20 metric tons and, as a comparison, on the right, a modern Streckeisen STS-2 broadband seismometer.


Left: extract of the soot seismogram of a strong earthquake near Sarnen on March 13, 1964.

Right: seismogram of the earthquake near Zug on February 11, 2012 (station SLUW).

Further information on this earthquake can be found on the panel entitled Samen

From the mid-1930s, the Swiss Seismological Service had four seismographs for data recording at its disposal. Today, the national seismic network encompasses more than 100 stations. The data of this modern network is transmitted in real time and no longer has to be collected from the individual stations.

Further information on the seismic network can be found on the triangular tower entitled Live Action



Sierre

What Happened in Sierre in 1946?

Friday evening, January 25, 1946: it was already dark, there was snow on the ground in Sierre. At around 6.32 p.m., the ground shook for a few seconds. People ran out into the streets, chimneys and tiles fell from the rooftops, endangering passers-by. The power went out, and the city was plunged into complete darkness for 10 minutes. The telephone lines were immediately overloaded.

It was only the next day that the full impact of the earthquake with a magnitude of 5.8 could be seen: 3 fatalities and 3,500 severely damaged buildings. The total damage was around CHF 26 million in current worth.



Many roads were cut off by the avalanches and landslides triggered by the earthquake. Today this kind of damage would have a major impact on the Valais economy for several months.

The national media varied in their reporting of the earth-quake. Some pointed out the destruction caused by the Second World War, which had ended the previous year, and noted by contrast that not a single building in Sierre

un violent tremblement de terre GROS DÉGATS A LA FIN DU MON

element de terre a été dans toute la Suisse

te de

JOURNAL DE SIERRE LE CONFÉDERÉ

PRÉLUDE A LA	FIN DU MONDE
$\label{eq:second} \begin{array}{l} \int_{-\infty}^{\infty} dt_{i}^{2} dt_{i}^{$	


Have a look at the current media coverage. Further information can be found on the panel entitled

What Would Happen If There Were a Similar Earthquake in the Rhone Valley Today?

Because the area is more densely settled, the consequences of an earthquake of similar magnitude would be much more severe today.

Unlike in 1946, the floor of the Rhone Valley is now densely populated and the site of major industrial plants. Added to this is the unfavorable subsoil: what are known as "site effects" can cause the amplitude of the earthquake waves to be increased up to 10 times along the soft sediment of the valley floor. This means that the vibrations would be much stronger in this region than in rock areas, which would cause greater building damage and could lead to houses collapsing. As even many new buildings could probably not withstand a strong earthquake under these conditions, the death toll would be likely to be much higher than in 1946.

Have a look at the flip book to see how the waves travel through the Rhone Valley and see how long they remain 'trapped" on the valley floor



There has been evidence of earthquakes in the history of Valais and its immediate vicinity since the 16th century (shown are earthquakes with a magnitude of 5.5 or greater). Since 1946 (shown are earthquakes with a magnitude of 2.0 or greater), seismic activity has been concen-trated in the central Valais region.

In 1946, it took two days to work out that the epicenter was in Valais. Today, this information would be on the Swiss Seis-mological Service's website within minutes.



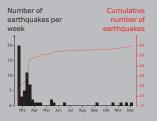
The inhabitants feared the buildings ould collapse because of all the aftershocks.





Shelter would need to be provided for thousands to tens of thousands of people who do not know if their homes are still habitable.



Sarnen







Time

What Happened in Sarnen in 1964?

Over a period of several months starting in February 1964, there were hundreds of earth-quakes in the Sarnen region. The two largest ones hit the region on February 17, with a magnitude of 5.0, and on March 14, with a magnitude of 5.7. The damage added up to CHF 16 million in current worth.

Although there were no fatalities or serious casualties, there was a real sense of fear of an even stronger earthquake. Several schools and churches were closed as a precautionary measure. After a few months, the earthquake swarm petered out without further major earthquakes.

The earthquakes caused most damage in the municipalities of Sarnen and Kerns, where barely a house was left unscathed.



Earthquakes often, but not always, occur in sequences. occur before the main shock and in the same area are The main shock in a sequence of earthquakes is the earth-quake with the biggest magnitude. Earthquakes that that occur in the same area after the main shock.

An earthquake swarm is a sequence of numerous earth- gle event standing out as the main shock. quakes in a similar area and at a similar time, with no sin-

Can Earthquakes Be Predicted?

Earthquakes cannot currently be predicted. However, sophisticated models allow increasingly accurate statements on how probable an earthquake of a specific magnitude is within a specific region at a specific time.

Smaller earthquakes significantly increase the probability of a subsequent severe earthquake occurring. However, in absolute terms, the probability is still very low.

The probability of an earthquake of equal or greater magnitude following in the seven days after an earthquake with a magnitude of 5.0 is around 10 percent. This means that, in 9 out of 10 cases, there will be no earthquake with a magnitude of 5.0 or higher in the following week.

Very strong ground movements triggered by an aftershock are around 1,000 times more likely to occur on the first day after an earthquake with a magnitude of 5.0 than the statistical mean (~1 in 500,000).

After a large earthquake, it takes several months or even years until the number of earthquakes recorded returns to the long-term average.

On average, the magnitude of the strongest aftershock is approximately one unit lower than that of the main shock. (After an earthquake with a magnitude of 6.0, the largest aftershocks would be expected to be of a magnitude of around 5.0)



Hazard

What Does Seismic Hazard Mean?

The seismic hazard specifies the probability that a specific ground acceleration will occur at a specific place within a specific period.

To estimate the seismic hazard, seismologists use region-al information about earthquake history, tectonics, and geology. They also evaluate historical damage reports and develop models of wave propagation. The produc-

Switzerland?

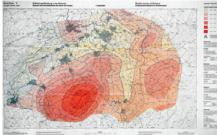
Switzerland has a medium seismic hazard compared to the European average. Earthquakes occur more often here than for example in Norway, and less often than in Italy or Greece.

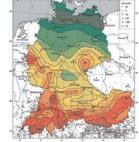
First seismic hazard map produced by the Swiss Seismological Service. Basis for the SIA norm 160 "Effects on Supporting Structures" (Ein-wirkungen auf Tragwerke) published in 1989.

Uniform seismic hazard map for Germany, Austria, and Switzerland (known as D-A-CH).

Most recent seismic hazard map (a new version is due in late 2014). Although it was only published in 2004, the findings were included in SIA norm 261 (2003 version).

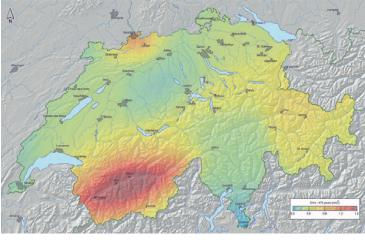






1977





2004

Seismic hazard maps not only show the level of ground dards. After all, the best protection against the consenovements that can be expected throughout Switzer-land, they also serve as a central basis for building stan-ing design.

And What about the Earthquake Risk?

The assessment of seismic hazard is the first step in order to determine and limit seismic risk. Despite the moderate hazard, earthquakes are seen as the natural hazard with the highest damage potential in Switzerland.

Find out more about the four components of earthquake risk by having a look at the triangular tower on this subject. Earthouake Risk



Organization



What Does the Swiss Seismological Service Do?

The Swiss Seismological Service's wide range of duties and activities are the result of statutory mandates that are mostly set out in Federal Council rulings. Its main tasks include:

- Monitoring of seismic activity in Switzerland and its neighboring countries
 Assessment of seismic hazard in Switzerland
 Swiss involvement in the international monitoring of the nuclear test ban treaty
- Warning and informing the authorities, the public, and the media

How Is the Swiss Seismological Service Organized?

unit of ETH Zurich and reports to the Vice President for Research and Economic Relations. It works in close conjunction with the Institute of Geophysics and the Depart-

The Swiss Seismological Service is a nondepartmental ment of Earth Sciences. The director of the Swiss Seismological Service is also a professor of seismology at the Department of Earth Sciences.



Who Works at the Swiss Seismological

Number of Employees

Around 60 employees distributed across roughly 50 full-time positions

Proportion of Men and Women



Distribution of Scientific, Technical, and Administrative Staff





ETH Zurich nent of Earth Scie

Steering Committee Intervention in Natural Hazards (LAINAT)

Den

Average Employment Conditions 13% permanent employees

3 to 5 years

1 full professor (Wiemer)

1 titular professor (Fäh)

as director of the Swiss Seismological Service

Service?

Number of Professors

Longest-Serving Employees (Permanent Positions)

(As at March 2014)

- Scientist: 31 years Administrative/technical staff: 12 years

Number of Employees Financed through Projects



What Does the Swiss Seismological Service Cost?

87% short-term contracts

Budget: approximately CHF 10 million per year (fluctuates between ± 1 to 2 million based on changing third-party funding)

Average Length of Employment for Scientists



Who Are the Swiss Seismological Service's Most Important Partners?

Cantons

The Swiss Seismological Service works closely with a constantly ensuring that the relevant agreements and number of partners. As a scientific service provider, it is contracts are in place to secure its independence.

International organizations

– СТВТО

International seismology organizatio (ISC, FDSN, ORFEUS) – Global Earthquake Model (GEM)



iss Humanitarian Aid Unit

Federal Office for Civil Protection - National Emergency Operations Centre

Swiss Federal Office of Energy

- Swiss Federal Nuclear Safety Inspectorate

- (Re-)insurance compan - Nagra - Geothermal energy - Nuclear industry - Construction engineer - SIA

Industry

w.seismo.ethz.ch

Incident Scenario

Help, the Earth Is Shaking, What Do I Do?! Earthquakes cannot be predicted. Possible effects and damage can, however, be minimized using simple measures.



What Should I Do During a Strong Earthquake?

1 Inside a building

- Take cover (e.g. under a sturdy table)
- Beware of falling objects and keep
- away from windows and glass walls, which may shatter
- Only leave the building when the surrounding area is safe

Outside

- (2) Stay outside, do not seek shelter in
 - a building Keep away from buildings, bridges, electricity pylons, large trees, and other things that could collapse or fall
 - Keep away from the shores of bodies of water

In a vehicle (3)

- Stop the vehicle and do not leave it during the earthquake
- Do not stop on a bridge, at an underpass, or in a tunnel, and keep away from buildings at the side of the road (danger of collapse)

(4)Be ready for aftershocks

- (11) Check the building for damage, and, if neces

Vhat Do I Do After a Strong Earthquake?

- sary, leave with caution (danager of collapse) Check the building and surrounding area for potential fires, and, if possible, extinguish (5) these or alert the fire service Check water and gas pipes and electrical wir-
- (14) ing for damage; turn off supply if suspected damage is found Seek information from television, radio, or on
- (6) the Internet Follow the instructions of emergency service 7 .
- personnel Only make phone calls in emergencies (danger of network overload)
- (8) .
- of network overload) No unnecessary travel by car (roads should be kept clear for emergency services) Be prepared for power cuts (trains, elevators, lights, electronic devices, etc.) (9)

What Can I Do Before a Strong Earthquake to Be

- Earthquake-resistant building design offers (10) • the best protection against the consequences of an earthquake; the primary goal of this type of design is to prevent the collapse of a build-ing and thereby avoid fatalities and injuries *Do you know whether the building in which you* live or work is earthquake resistant? Taking out earthquake insurance is another
 - option for reducing your personal (financial)
- risk Make sure that objects that could fall down or topple over, and thereby cause injuries, are secured (12) •
- secured
 Prepare an emergency kit containing emergency provisions (especially water), torch, battery-powered radio, first-aid box, emergency medication, cash, and copies of important documents
- gas, water, and electricity are and how to turn them off (14) • Know where the main valves and switches for

(15)

The Swiss Seismological Service provides the population, media, and authorities with up-to-date information on the earthquake as well as regarding the danger of aftershocks. The 24-hour on-call service of the Swiss Seismological Service coordinates additional measures, and is available for the provision of further details.

Further information about curren earthquakes can be found on the panel entitled



Communication

How Can I Find Out within Seconds Whether There Has Been an Earthquake in Switzerland?

On the website of the Swiss Seismological Service (www.seismo.ethz.ch), you can find detailed informa-tion on current earthquakes at home and abroad within around 90 seconds, plus a range of background informa-tion about the natural hazard with the highest damage potential in Switzerland.

Since September 2013, the Swiss Seismological Service After a noticeable earthquake, the seismologists at the has tweeted in four languages about every earthquake in Switzerland or its neighboring countries with a magnitude of 2.5 or greater (@seismoCH_D, @seismoCH_I, @seismoCH_F, @seismoCH_E).

people currently follow the Swiss Seismological Ser-

400


58*.*000 people visit the Swiss Seismological Service's website

in an average month with no major earthquakes.

270.879

is the current visitor record in February 2012 after the earthquake near Zug with a magnitude of 4.2

www



Swiss Seismological Service often give interviews for television, radio, or newspapers.

1.000

media inquiries have been answered by the Swiss Seismological Service in the last five years

107

media reports were published in March 2011 after the Tohoku earthquake in Japan (magnitude of 9.0).

79

media reports were published in February 2012 after the Zug earthquake (magnitude of 4.2).



16

media reports were published in December 2013 after the two earthquakes near Sargans (magnitudes of 4.1 and 3.5).

The attached leaflet contains a selection of newspaper articles about earthquakes in Switzerland

븊

cher Erdbebendienst nico Svizzero ological Service

Have You Felt an Earthquake? **Report It to Us!**

Enter your observations in the online questionnaire at www.seismo.ethz.ch. This information helps determine the macroseismic intensity (a measure of the effects of an earthquake on infrastructure, environment, and people).

ľ

6,318

questionnaires were completed after the earthquake in the canton of Aargau on November 12, 2005 (magni-tude of 4.1). This is a record!

40

questionnaires are completed on average after an earthquake that can be felt but is not strong.

1,100

questionnaires were submitted by post after the earth-quake in Sierre on January 25, 1946 (magnitude of 5.8).

Have a look at the attached questionnaire and find out what information is relevant to macroseismic intensity.

What Does an Earthquake Feel Like?

Visit the earthquake simulator in the focus Terra museum to find out how various earthquakes would have felt without risking injury. There are free guided tours every Sunday.

40

visitors, on average, are shaken by the earthquake simulator every Sunday.

school groups, on average, visit the simulator every month.

1,400

people were amazed by the earthquake simulator when it opened in 2010 and when they tried it out at Scientifica 2013.



Future

The Swiss Seismological Service in



Will we be able to receive an alarm on our cell phones a few seconds before every strong earthquake? No, that will only be possible in very rare cases.

Earthquake waves travel at around three to four kilometers a second, which is considerably slower than electromagnetic waves. These waves can spread information and warnings about earthquakes happening at that very moment at the speed of light. In Japan and California, more remote regions can thus be warned about strong earthquakes with a magnitude of 6.5 or greater a few seconds before the shaking starts. This will also be technically possible in Switzerland in 10 years' time. However, strong earthquakes that cause damage across large distances are relatively rare in Switzerland. As early warnings can only be sent out after the earthquake waves have already traveled a certain distance from the epicenter (because of what is known as the blind zone), the practical benefits in Switzerland remain to be clarified. However, the Swiss Seismological Service will be able to provide information and warnings about earthquakes more and more quickly in the future.

years

50

years

Will we be able to predict earthquakes reliably? Who knows. Earthquake prediction is the holy grail of earthquake research. For decades, scientists have been looking for reliable indicators of forthcoming earthquakes, but their efforts have been fruitless to date. Neither earthquake clouds, radon concentration, seismic calm, electromagnetic signals nor animal behavior are reliable indicators. Earthquakes still happen with no clear warnings. The only exceptions are foreshocks, which occur before some main shocks – but it is only when the main shock happens that you know for sure that it actually was a foreshock.

Perhaps earthquakes are a natural hazard that can never be reliably predicted – a chaotic, nonlinear process. Or maybe scientists will come up with something. Time will tell!

100

years


Visitors to Scientifica 2013 practice constructing an earthquake-resistant building. Will we be able to prevent earthquakes? No, but we can drastically reduce the earthquake risk! We will probably not have learned how to prevent earthquakes. However, we may have learned how to live with earthquakes without damage to property and injury to people. It is not earthquakes that kill people, it is houses. Earthquake risk is very much dependent on structural design.

It Is in Our Hands

We could keep our towns and cities safe from earthquakes at comparatively little cost.

We Think

A good investment for the future as the next earthquake is always coming, even in Switzerland!



Triangular Towers

What Seismometers Record

Further information on seismometers and seismic networks can be found on the triangular tower entitled Live Action



Seismometer



Seismometer

At present, the Swiss Seismological Service focuses its research on the Rhone Glacier and the continental ice sheet in Greenland. Together with observations from classic gla-ciology, it is hoped that seismic measure-ments will shed light on the motion of the ice, thanks to seismometers placed tempo-rarily on the glaciers.



In Greenland, the Swiss Seismological Service was involved in setting up a permanent seismic network with the aim of documenting and monitoring changes in the Greenland ice sheet.



Icequakes

What Do Seismometers on Glaciers Help Us to See?

While they cannot be observed directly, the processes under way inside the glacier can be recorded indirectly with the aid of seismometers. Seismometers on or near the glacier enable scientists to "listen in" on the glacier. The frequency, location, and form of these icequakes are analyzed in scientific studies. The following processes are responsible for causing icequakes: crevasse formation, water runoff (through "moulins" to the glacier bed), sliding of the glacier along the glacier bed, calving (the breaking off of an iceberg into a lake or into the sea).


Research into glaciers has a long tradition at the Swiss Seismological Service. Currently, the Swiss Seismolog-ical Service is collaborating closely with glaciologists at



forecasts of the future development of glaciers are es-sential for the future development in areas such as en-

(1)

Glaciers often play an important role in discussions about ergy supply with hydroelectric power and tourism. For climate change. In a global sense, above all the change of the sea level is of major importance; in Switzerland, below the glacier with seismometers to understand the interplay between the retreat of the glaciers, higher tem-peratures, and the volume of melt water.



Waterproof box with battery and data recording device

Solar panel for power supply

Seismometer cable

(2)

(3)

4

5

Cloth to reduce the melting of the ice; the seismometer is located beneath this







Man-Made Earthquakes


What Are Man-Made Earthquakes?

The subsoil is in constant motion, which is why minor and major earthquakes shake the earth every day. However, not all of these vibrations are of natural origin - some are triggered by human activity. In such cases, science speaks of "induced earthquakes" or "induced seismicity."

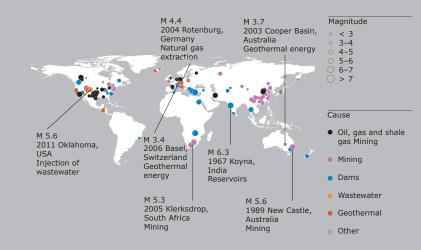
Which Human Activities Trigger Induced Earthquakes?

Technical interferences with the subsoil induce seismicity. With few exceptions, these earthquakes are very small and hardly noticeable on the surface. In Switzerland, man-made earthquakes are mainly related to geothermal energy projects. In 2006, an earthquake with a magnitude of 3.4 was triggered in Basel by water being injected at high pressure into the ground, and an earthquake with a magnitude of 3.5 was triggered near St. Gallen in 2013.


But earthquakes are also triggered when the subsoil is breached for other reasons. You can find several selected examples and their backgrounds in the interactive image.



Overview of the earthquakes triggered by human activity, color classified according to their triggering mecha-nisms. Published data from 1930 to present.



Not noticeable (m Barely noticeable Moticeable (Magni



000 n

y 2, 2007: Magnitude 3.3 16, 2007: Magnitude 3.2 6, 2007: Magnitude 3.1 er 8, 2006: Magnitude 3.4

The goal of geothermal projects is to acquire energy. To do this, cold water is pumped several kilometers deep into bumped several knowled's deep into the ground, where it heats up. The hot water is then conveyed back to the surface. To ensure that the water can circulate, the permeability of the rock must be increased. Injecting water under high pressure creates small cracks, accompanied by microearthquakes. These minor earthquakes provide important information about the (increased) permeability of the rock. Unfortunately, earthquakes that are noticeable on the surface and that even cause damage can also occur.





Other Signals

Triggering an earthquake yourself? A seismometer is installed at the bottom of the museum tower's staircase in *focus*Terra, which is capable of recording even the slightest tremors. *focus*Terra

Natural or Man-Made?

Seismometers are highly sensitive measuring devices that record natural as well as manmade ground movements. These signals may originate in the direct surroundings or – in some cases – on the other side of the earth.

Guess whether the signals are man-made or natural and who or what triggered them.



Icequake: natural An opening crevasse on the Rhone Glacier, recorded on the glacier.



Sonic boom: man-made October 10, 2013, sonic boom, triggered by two fighter jets in Switzerland.



Blasting: man-made Blasting work in a quarry in Switzerland.



Local earthquake: natural February 11, 2012, earthquake near Zug with a magnitude of 4.2.



Rockfall: natural Rockfall in Switzerland.



Nuclear testing, DPRK: man-made February 12, 2013, underground nuclear weapons test in North Korea. The signal traveled around the world.

world.



Teleseismic earthquake: natural March 11, 2011, earthquake in Tohoku (Japan) with a magnitude of 9.0. The signal traveled around the world.



Induced earthquake: man-made January 6, 2007, earthquake in Basel with a magnitude of 3.1, caused by deep drilling for the geothermal project in Basel.




Real-Time Data

Was There an Earthquake?

More than 100 seismic monitoring stations in the national measuring station network constantly monitor earthquake activity in Switzerland and its neighboring countries. They record every tremor, and as soon as an earthquake is detected, the Swiss Seismological Service immediately publishes details about the location, the magnitude, and the possible effects.


Have a look at the monitors to see what seismometers are currently recording and whether there has been an earthquake in the past hours. The vertical components of the five measuring stations are displayed.



Real-time signals of the last five minutes transmitted by five seismic stations in Switzerland.

Maybe you will discover an earthquake that has just occurred in Switzerland.


Earthquakes with a magnitude of $2.0\ \text{or greater}$ are usually visible to the naked eye.



Here you can see the seismic monitoring data of the last four hours in Switzerland.

The red lines automatically mark detected possible earthquakes. The signals are not processed until several stations have triggered. If the automatic data processing system detects an earthquake, it triggers a corresponding signal. Blue and green lines indicate that a seismologist has identified the earthquake manually.

The map on the right shows the earthquakes in Switzerland in the past 90 days.




Look and see where earthquakes have occurred around the world in the past 24 hours.

The highest amplitudes indicate earthquakes that have occurred somewhere in the world. The highly sensitive seismometers of the national seismic network record the tremors that these earthquakes have caused in Switzerland.

Compared with the signals of local earthquakes on the upper monitors, the tremors of teleseismic earthquakes last longer and have different frequencies.

The map on the right shows all earthquakes worldwide with a magnitude of 5.0 or greater in the past 24 hours.





more about the sei

apshot 06 at ...ch to find out

Seismic Network

Neighborhood?

Quite likely, because the seismometers installed and maintained by the Swiss Seismolog-ical Service are distributed throughout Switzerland. The installations are just as varied as the locations: while some stations are located directly in the city center under unobtrusive covers, others are embedded in mountain pastures or anchored in dams.

The measuring devices (seismometers), which jointly com- 🔺 Strong motion network: pose the national Swiss network, can be classified into three types with different application focuses:

Broadband network: Highly sensitive broadband seismometers register even the slightest ground tremors caused by local as well as strong, very remote earthquakes. The stations are installed in remote locations on solid rock.

- Seismometers that are suited for measuring strong local tremors. These are mainly located in settlement areas and high-risk regions.
- Temporary networks:
- Seismometers with which the Swiss Seismological Service boosts the network in case of increased natural seismic activity or monitors seismic activity in the context of construction or industry projects by third-party assignment.






Construction of a Seismic Station

How Is a Seismic Station Constructed?

Follow the construction of a permanent seismic station in the Mont Terri (JU) rock laboratory.





The seismometer is installed in Mont Terri (JU).



Schematic representation of a typical seismic station in the strong motion network. The seismometer (green) is attached to a concrete base that is anchored in the ground. The orange box houses the data transmission instruments.

On the way to the seismic station in the Mont Terri (JU) rock laboratory, 300 meters below the earth's surface.







Earthqua	ke Energy
----------	-----------

(M7)

Violent

Severe

ShakeMap (earthquake scenarios Basel)

Magnitud

7

6

5

Intensity (EMS-98)

X+

IX

VIII

Effects

What Do I Have to Expect in Case of an Earthquake with a Magnitude of 6.0 or Greater in Switzerland? Effects:

Destructive

High likelihood of severe damage to buildings, even to very stable structures. Buildings may also collapse. The earthquake is felt across a very wide area, people are alarmed and lose balance. This corresponds to an intensity of IX and more. Approximately every 50 to 100 years 1356 in Basel (BS), magnitude of 6.6 Approximately 500 to 5,000

Likelihood of severe damage to buildings. Less stable structures may also collapse. Damage is highly likely to be caused by falling objects in buildings. The earthquake is felt across a wide area,

What Do I Have to Expect in Case of an Earthquake with a Magnitude between 5.5 and 6.0 in Switzerland?

Causes severe damage to buildings

Effects:

Frequency*:

Last event: Fatalities:

Frequency*:

Last event:

Fatalities:



people are alarmed and lose balance. This corresponds to a maximal intensity of VIII. Approximately every 10 to 50 years 1946 near Sierre (VS), magnitude of 5.8 0 to 50

What Do I Have to Expect in Case of an Earthquake with a Magnitude between 4.5 and 5.5 in Switzerland?

Strong



M5

Moderate

l iaht

(M3)

Weak

IV

II-

TIT

Frequency*: Last event: Fatalities:

Effects:

Effects:

Isolated, minor damage to building

Likelihood of damage to buildings such as cracks in plaster. High likelihood of larger cracks in walls and interior wall collapse in less stable buildings. Damage is likely to be caused by falling objects in buildings. The earthquake is felt across a wide area, people are alarmed. This corresponds to a maximal intensity of VII. Approximately every 5 to 10 years 1991 near Vaz (GR), magnitude of 4.9 None to be expected



Felt across a wide area, likelihood of minor damage to buildings Likelihood of minor damage to less stable structures. Damage may be caused by falling objects in buildings. The earthquake is felt across a wide area, people might be alarmed. This corresponds to a maximal intensity between III and VI. Approximately 2 to 6 per year 2013 near Sargans (SG), magnitude of 4.1 None

Frequency*: Last event: Fatalities:

Effects:

Frequency*:

Last event.

Fatalities:

3

2



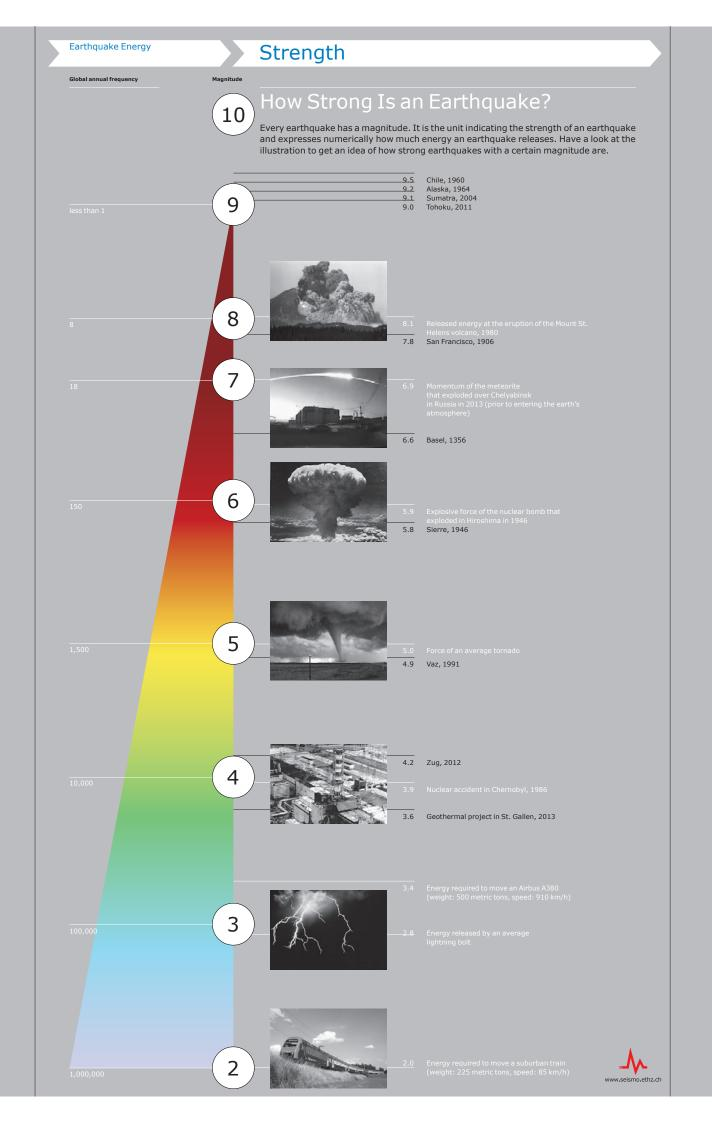
May be felt in the direct vicinity

Only a few people close to the epicenter may notice the earthquake. No likelihood of damage to buildings. This corresponds to an intensity of III or lower. Approximately 10 to 20 per year Have a look at our website None

Not felt

* The frequency refers to earthquakes in Switzerland and its neighboring countries





Energy

7) 7.0 Haiti, 2010



The sizes of the circles represent the energy that different earthquakes have released in Switzerland and abroad.

6

5.8 Sierre, 1946

6.6 Basel, 1356

5 4

3.6 Geothermal project in St. Gallen, 2013

3.4 Geothermal project in Basel, 2006



your earthquake risk with iquake risk tool at

it can be reduced.

and find out how

Local Subsoil

What Makes Up the Earthquake Risk?

The seismic risk is made up of four components: the seismic hazard, the local subsoil, the factors describing the affected assets (population density and space utilization), and their vulnerability (type and quality of building construction and infrastructure).

How Does the Local Subsoil Influence the Earthquake Risk?

Soft soils especially increase those wave types that cause the worst damage to buildings. A building constructed on rocky ground therefore suffers less damage through earthquakes than the same building erected on sediments.

Experiment

Lightly hit the short side of the model with the hammer and watch what happens to the buildings.

Softening of the subsoil on a street in Christchurch (NZ) caused by the earthquake on February 22, 2012. The soft subsoil loses its solidity due to the tremors, which is why heavy objects such as vehicles or buildings sink into it.





Vulnerability

Do All Buildings Resist Earthquakes to the Same Degree?

Some buildings withstand an earthquake better than others. In Switzerland, buildings made of reinforced concrete are, for example, better protected against stronger earthquakes than older brick buildings, which are quite common. The better your house resists an earthquake, the less is going to happen to you if an earthquake occurs.

Experiment

 $\ensuremath{\mathsf{Try}}$ to construct the house standing on the vibrating table so that it resists the tremors of an earthquake.





Earthquake Risk

Hazard and Values

How Does Seismic Hazard Influence the Risk?


-urtrier information on the seismic nazard in Switzerland can be found on the panel entitled Hazard Seismic hazard describes the likelihood with which a certain ground acceleration can be expected in a specific location within a specific period of time. The seismic hazard map shows where stronger earthquakes are to be expected in Switzerland.

Which Role Do the Available Values Play?

Earthquakes cause more damage in areas with a well-developed infrastructure where a lot of people live and work than in areas with a low population density and a lower value concentration.



In urban environments with a high value concentration, earthquakes cause severe damage.



Rural regions without settlements and infrastructure are less susceptible to damage caused by earthquakes.

Experiment



Art

What Are Earthquakes Doing in Art?


Quite a bit ... Listen to the sounds of earthquakes, look at pictures and photographs inspired by the movements of earthquakes, or immerse yourself in the world of dance.



i i i i i i i i i i i i i i i i i i i	
i	
1 Contraction of the second seco	
1	
i	
I	
i	
1	Touch screen
1	
i	
1	
1	
i i i i i i i i i i i i i i i i i i i	
1	
I	

How about the Photographic Abilities of the Earthquake Simulator?

As part of her bachelor's thesis in visual communication at the Zurich University of the Arts, Ramona Tschuppert spent a day in the earthquake simulator of the Swiss Seismological Service. As a result of different exposure methods, the vibrations resulted in fascinating pictures.



The structure of the water's surface is captured by the exposure. The image is then transferred directly to light-sensitive photo paper.

Left: earthquake in Northridge (1994, magnitude of 6.7).

Right: earthquake in Taiwan (1999, magnitude of 7.6).

The movement of the water deforms the structure of a stripe pattern.

Left: earthquake in Northridge (1994, magnitude of 6.7).

Right: earthquake in Taiwan (1999, magnitude of 7.6).





A Mountain of Data

How Large Is the Annual Mountain of Data Collected by the Swiss Seismological Service?

Seismologists are keen collectors of data: their networks of seismometers allow them to map even the slightest ground movements. The mountain of data collected in Switzerland alone has an annual volume of two to three terabytes. This comes to more than 3,000 gigabytes.

What Is the Best Way to Obtain Good Data?

Good data, meaning high-quality scientific data, is produced by especially dense seismic networks equipped with high-quality measuring devices: the denser the network and the better the measuring devices are, the smaller the earthquakes that can be reliably recorded.

Every day, the Swiss seismic network even records multiple earthquakes that are too weak to be felt. The recording quality in highly seismically active areas such as California and Japan is as good or better, but there are

still earthquakes that go undiscovered under the world's oceans that would be strong enough to cause minor damage if they took place in a city.

If enough seismometers could be distributed around the world to record all of the earthquakes with a magnitude of 2.0 or higher, there would be around one and a half million earthquakes a year, with one happening every 20 seconds on average.

What Does This Mountain of Data Serve For?

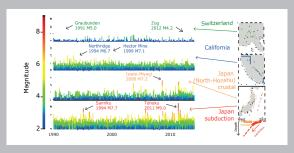
Certain patterns can be identified using the large quantity of seismic data. They allow us to draw conclusions about the size distribution and geographical distribution of earthquakes. This information, in turn, serves as the basis for risk analysis and research into the exact causes and mechanisms of earthquakes.

The table shows how many earthquakes of each magnitude happen all over the world every year.

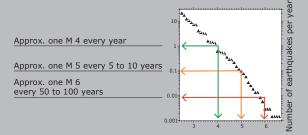
	Magnitude	Annual average	
	0 and all and		**
	8 and above	1	**
	7.0-7.9	15	**
	6.0-6.9	134	*
	5.0-5.9	1,319	*
5	4.0-4.9	13,000	
	3.0-3.9	130,000	
	2.0-2.9	1,300,000	
			12

** Based on observations since 1900. * Based on observations since 1990.

Compare the time lines and see how often earthquakes occur.



If you look back more than 20 years, you can see that Switzerland has experienced a few relatively large earthquakes.



Mangitude

Find out how high the seismic hazard is in Switzerland Hazard

Small earthquakes are much more common than large ones. As a rule of thumb: for every earthquake observed with a magnitude of 7.0, there are ten with a magnitude of 6.0, one hundred with a magnitude of 5.0 or one thousand with a magnitude of 4.0. This means that the number of earthquakes reduces by a factor of 10 for each increasing magnitude unit. This rule of thumb applies irrespective of the total number of earthquakes.

Have a look at the triangular tower entitled Earthquake Energy to find out what the different magnitudes mean

This figure shows all of the earthquakes recorded in Switzerland, California, and Japan since 1990. For Japan, a distinction is made between two types of earthquakes: crustal earthquakes (below North Honshu up to a depth of 30 kilometers) and earthquakes along the subducting (submerging) plate. Experience shows that the largest earthquakes in the world occur along subduction zones, including the Tohoku earthquake in 2011, which had a magnitude of 9.0.

The magnitude frequency diagram shows the average annual occurrence of Swiss earthquakes of different magnitudes over the last 700 years.

Since earthquakes do not occur at regular intervals and since the given years just show statistical averages, seismologists tend to talk about probability of occurrence: there is a one percent probability of an earthquake of magnitude 6.0 occurring in Switzerland this year.

Further information can be found on the panel entitled History lave a look at

napsnot 09 at nz.ch to find out

Mars


One of these instruments is a seismometer, which is supposed to record marsquakes over a period of two years.

InSight stands for Interior Exploration using Seismic InSight might help in answering one of the most funda-Investigations, Geodesy and Heat Transport. It is a NASA mental questions of planet and solar system research, mission with the aim of transporting geophysical instru-ments to Mars in 2016 to research the planet's interior. cluding earth) over four billion years ago.

via ETH Zurich, whereby the Aerospace Electronics & thus recording and localizing the seismic activity on Instruments Laboratory (AEIL) of the Institute of Geo-physics is in charge of the seismometer's acquisition

Various European countries are developing scientific in-struments for InSight, amongst them the broadband seismometer (SEIS). Switzerland contributes to InSight

In two animated videos, you can see how InSight unfolds and installs the instruments on the surface of Mars.



What Is a Seismometer Doing on Mars?

During its two-year operating time, the seismometer will record meteor strikes and the seismic activity on Mars. Scientists plan to use this data to create detailed models of the inner structure of planet Mars.

In contrast, we know a lot about the seismic activity in the Alpine region and about the Earth's composition thanks to the global and dense local seismic networks and the reports about earthquakes during the last millennium. On Mars, however, we will be entering virgin seismic territory.



- Landing system,
- electronics, and communication
- Solar panel
- Heat sensor
- 2 3 4 5 Seismometer
- Inside Mars



Maps

(inside the rotunda)

Tectonics

The tectonic map shows the geological units on Swiss territory together with the known fault lines and rupture zones in the Earth's crust. These occur because the tectonic plates rub against each other, and through tension in these plates.

Earthquakes

Epicenters of all earthquakes in Switzerland with a magnitude of 2.0 or greater since 1975.

Historic Earthquakes

Earthquakes with a magnitude of 4 or greater since the year 250. The bigger the circle, the stronger the earthquake, the brighter the color, the older the earthquake.

Seismic Hazard

The seismic hazard specifies the probability that a specific ground acceleration will occur at a specific place within a specific period. The redder the region on the map, the higher the hazard in this region.



Zug 2012 ShakeMap

ShakeMap of the earthquake with a magnitude of 4.2 near Zug in 2012. A ShakeMap depicts the ground shaking on the surface triggered by an earthquake. The Swiss Seismological Service publishes a ShakeMap for every earthquake with a magnitude of 2.5 or greater.

Sierre 1946 ShakeMap

Expected ShakeMap if an earthquake with magnitude 5.8 was to strike Sierre today. A ShakeMap depicts the ground shaking on the surface triggered by an earthquake. The Swiss Seismological Service publishes a ShakeMap for every earthquake with a magnitude of 2.5 or greater.

Basel 1356 ShakeMap

Expected ShakeMap if an earthquake with magnitude 6.6 was to strike Basel today. A ShakeMap depicts the ground shaking on the surface triggered by an earthquake. The Swiss Seismological Service publishes a ShakeMap for every earthquake with a magnitude of 2.5 or greater.

Seismic Network

The Swiss seismic network incorporates more than 100 seismic stations. Broadband seismometers (red) register even the slightest ground tremors caused by weak, local as well as strong, very remote earthquakes. Strongmotion seismometers (blue) are especially suited for measuring strong local tremors. Temporary networks (yellow) serve to densify the permanent network in case of increased natural seismic activity or to monitor any seismic activity in the context of construction or industry projects. Seismo@School stations (orange) are installed for teaching purposes in schools.



Animations

(inside the rotunda)

Earthquakes in Switzerland

The animation shows the epicenters of the earthquakes with a magnitude of 2.5 or greater from 1975 to 2014 recorded with the corresponding instruments.

Every year, between 500 and 800 earthquakes occur in Switzerland. Around 10 of those are strong enough (magnitude of approximately 2.5 or greater) to be noticed by the population.

Earthquake Swarm in Diemtigen in 2014

Since April 13, 2014, the Swiss Seismological Service registered over 150 earthquakes with magnitudes between –0.1 and 2.7 near Diemtigen. In earthquake swarms numerous tremors occur over a longer period without a clear sequence of foreshocks, main shocks, and aftershocks. Swarm activities usually end after a few weeks or months; in rare cases, the strength and number of the tremors increase over time.

Induced Seismicity, Geothermal Energy Project in St. Gallen

Induced seismicity occurs when geotechnical interference changes the tension in the subsoil. In deep geothermal energy projects, numerous small earthquakes are often intentionally triggered to increase the permeability of the rock and thus the profitability of a project.

The animation shows all earthquakes in 2013 and 2014 that occurred in the region of the geothermal energy project near St. Gallen, which has been shelved for the time being.



Seismic Network

The animation shows the development of the seismic network from 1989 to 2014.

Broadband seismometers register even the slightest ground tremors caused by weak, local as well as strong, very remote earthquakes. Strongmotion seismometers are especially suited for measuring strong local tremors.

Spread of Seismic Waves

Computer simulation of the earthquake with a magnitude of 5.8 near Sierre in 1946. The redder the seismic waves, the stronger the tremors that occurred in this region.





Schweizerischer Erdbebendienst ETH Zürich Sonneggstrasse 5 8092 Zürich



© 2014